July Climate Bulletin for Tourism

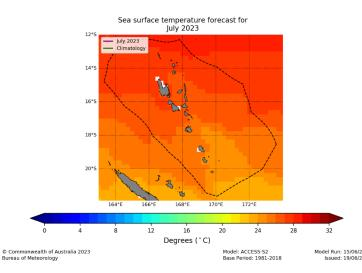
A monthly bulletin issued by the Vanuatu Meteorology & Geo-hazards Department that provides concise one-month outlook on climatic conditions over Vanuatu that local tourism operators and tourists can use for better decision-making.



El Niño-Southern Oscillation (ENSO)

ENSO status is neutral with an El Niño ALERT in place. This means there is a high chance of an El Niño occurring this year. El Niño events typically increase the chance of below average rainfall in Vanuatu.

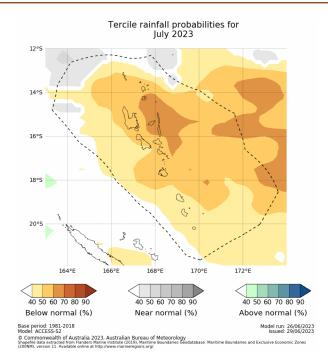
El Niño Saoten Osileisen hemi stap long NUTREL. Be aotluk istap long El Niño ALERT. Hemia I minim se I kat bigfala Janis blo wan El Niño I fom lo yia ya. Lo taim blo El Niño Janis blo kasem ren hemi godown Plante bitim avarej.



Sea Surface Temperature Forecast

Sea surface temperatures are expected to be above 25°C for most of the country, and up to 28°C in northern islands.

Tempreja blong solwora bambae I kasem 28 °C lo olgeta noten aelans mo 25°C lo efri nara aelan lo Vanuatu.



Rainfall Outlook

Rainfall is likely to be below average for all islands this month, with higher confidence for Torba, Penama and Shefa provinces.

I kat Janis blo kasem ol bilou nomol renfol lo manis blo julae, lo full kaontri.wetem bilou nomol renfol ya, I kat hae lukluk se bae happen mo nao lo TORBA, PENAMA mo SHEFA.





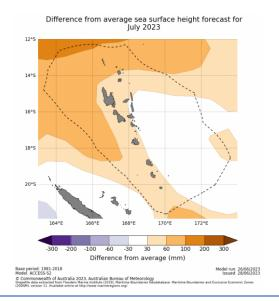













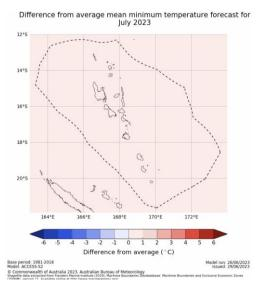
Sea Level Forecast

Sea level is likely to be higher than normal with 3-6cm higher sea levels throughout the majority of the country.

Level blong solwota bae save hae bitim nomol wetern ol difrens blong 3cm kasem 6cm long ful kaontri.

Maximum and Minimum Temperature Outlook





Slightly above average (0-1°C) day-time temperatures are expected over the country. Slightly above average (0-1°C) night-time temperatures are expected over the country.

Tempreja blong dei mo nait hemi stap go down mo ples I stap kolkol be ol klaemet model oli stap soem se Tempereja blo dei mo nait hemi still stap yet abav lo avarej, wetem difrens blong 0-1°C..

Tide Outlook for July

Port Vila Harbour					
Lowest Tide	Date	Time (VUT)	Highest Tide	Date	Time (VUT)
0.04m	5 July	1:16pm	1.47m	4 July	5:28am

Luganville Harbour					
Lowest Tide	Date	Time (VUT)	Highest Tide	Date	Time (VUT)
0.07m	4 July	11:43am	1.78m	4 July	4:46am

Moon Phases for July

Fes Kwata	Ful Moon	Las Kwata	Niu Moon
26 July	3 July	10 July	18 July







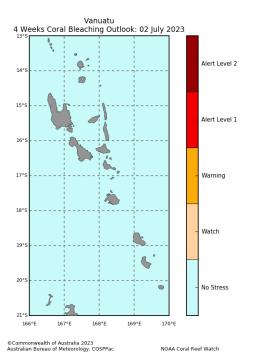












Coral Bleaching Outlook

A No Stress outlook is forecasted for all islands this month.

Aotluk I soem se bae inogat stress long ol korel long manis ya.

Volcanic Alert Level as of June 1



Vanuatu Volcanic Activity Summary			
Volcanoes	Current Alert Level		
Yasur (Tanna)	2		
Lopevi (Lopevi)	2		
Manaro Voui (Ambae)	2		
Mount Garet (Gaua)	2		
East Epi	1		
Benbow and Marum (Ambrym)	1		
Suretamatai (Vanua Lava)	1		

Title	Level of Alert
Very Large Eruption	5
Moderate Eruption	4
Minor Eruption	3
Major Unrest	2
Signs of Volcanic Unrest	1
Normal	0

For the latest Volcanic Alert Bulletin, visit:

https://www.vmgd.gov.vu/vmgd/index.php/geohazards/volcano/volcano-info/current-volcanic-activity

Bulletin Highlights for July 2023				
ENSO:	El Niño ALERT	Max Temp:	\uparrow	
SST:	\uparrow	Min Temp:	\uparrow	
Rainfall:	\downarrow	Coral Bleaching:	\	
Sea Level:	↑	Volcanos:	-	















			Recommended Actions			
			Tourism Operators	Tourists		
	R ai nf	Below normal	Use water wisely (e.g., watering lawn/ gardens during cool morning/ evening hours)	Use water wisely (use water taps responsibly, reduce shower times)		
	all		Provide tourists with resource on water saving behaviour	Travel with reusable water bottle and filter Support eco-tourism initiatives with a water		
			Heavily mulch flower beds to reduce evaporation	conservation focus Participate in activities with less reliance on water (e.g., go bush hiking instead of		
			Desalination plants Avoid use of fire	swimming)		
		Above normal	Save enough water for consumption	Participate in indoor activities		
			Increase water activities	Participate in water-based activities		
			Increase shelter to accommodate rain day activities			
	Te m	Above normal	Build low huts near beaches to cool off	Apply SPF30+ sunscreen every 2 hours		
	pe		Encourage sun safe behaviour for tourists	Adjust outdoor activities to avoid thermal		
CI	ra tu		(sunscreen, staying in shade, etc.)	stress		
im at	re		Do not remove branches from trees nearby	Stay in the shade where possible		
e V			Heavily mulch flower beds	Keep hydrated		
ar ia			Provide shade tents and cooling stations	Reduce excess movement		
bl e			Use structural or mechanical aid (e.g., umbrellas or wind breaks)	Wear a shirt, hat, and sunglasses		
			Avoid areas of unfavourable weather conditions (e.g., move from sun to shade)			
	С	Above normal	Reduce stormwater and fertilizer runoff	Do not litter in the marine environment		
	or al		Avoid using herbicides and pesticides	If participating in snorkelling or other water		
	BI		Work with government to move towards	activities nearby coral reefs, take care to not damage coral reefs by stepping		
	ea ch		renewable energy	on, hitting, or touching corals		
	in		For operators nearby coral, provide	Ensure sunscreen you use is safe for		
	g Le		extensive education to tourists on how	marine life		
	ve		to avoid damaging coral reefs			
			When anchoring boats, avoid anchoring near places with coral reefs			
			Tour boats to avoid releasing grey-water discharge or other water pollutants that can be damaging to marine environment			

For more info, contact us:

VMGD: Free Toll (116) Telephone (+678 23866) Email (climate@meteo.gov.vu)

Tourism office: Telephone (+678 33400) Email (tourism@vanuatu.gov.vu)













